The Design and Implementation of a Portable Aircraft Signal Processor

Nicholas Pease npease21@rsu19.net

\$532.7

Total project cost

2+ Years

From original emails to project completion

525,924+

Total Lines of Code and Generated Files

How My Device Works

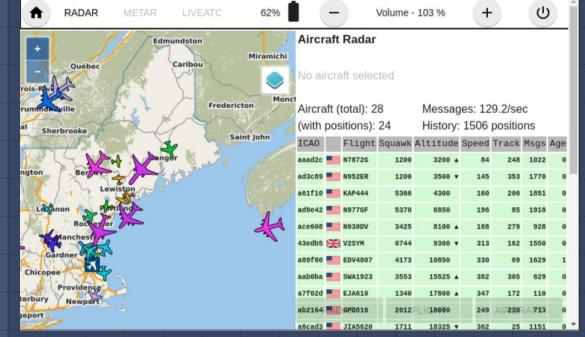
Step 1 Aircraft flies into radio range (200NM) (Not to Scale) Step 3 Aircraft transmits periodic surface position OR Aeading and speed updates. Device logs these and ARTCC "interrogates" airplane for position updates position of aircraft

Step 2 Device logs aircrafts ICAO address and waits for positional data Step 4

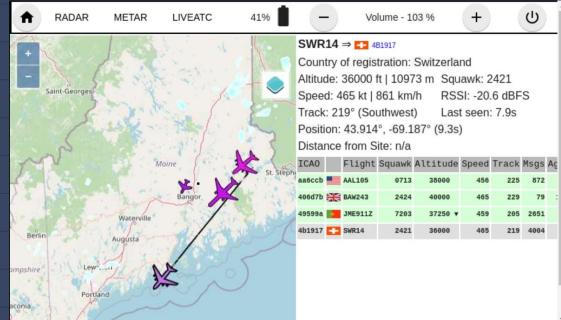
Device logs current GPS coordinates, speed, and heading and displays on map

ADS-B Reception and Display

- Takes the output from the dump1090 software and put it on a map
- Gathers information from flight such as country of registration, speed, track and position
- Multiple map types available including aviation navigation maps, street maps, and satellite maps

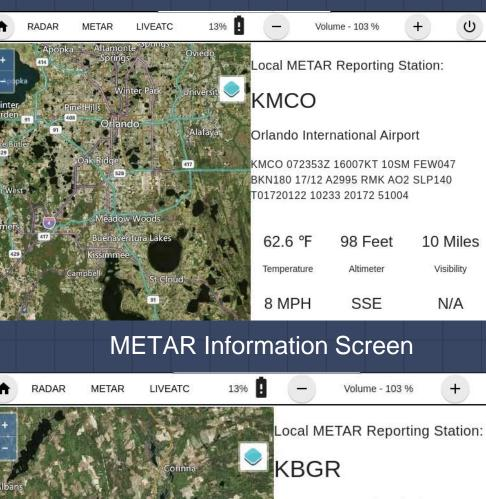


ADS-B Radar Screen with Aircraft in Range



METAR Weather Information

- METAR: Meteorological Aerodrome Report.
- Gets the closest METAR report to the station in the middle of the map.
- Parses one line report into specific fields.
- Services provided by AVWX.rest



Bangor International Airport

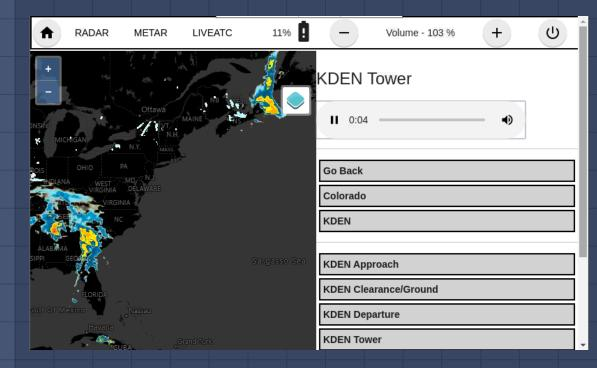
KBGR 072353Z 31010KT 10SM FEW200 M02/M08 A2993 RMK AO2 SLP138 4/005 T10221083 10011 21022 51010

24

28.4 °F	98 Feet	10 Miles
Temperature	Altimeter	Visibility
12 MPH	NW	N/A

Live Aircraft Audio by LiveATC

- Draws information from custom generated file
- Fetches audio streams from liveatc.net
- Wrote the file generation script, the web crawler, and the interface all myself



Live Air Traffic Control Screen (Audio Excerpt from KDEN Tower) 1/7/2021

Airport Arrivals and

Departures

- Pulls airport arrivals and departures from selected airport
- Created the api and generated the lookup file
- Data fetched from flightaware.com

Arrivals

f Maine

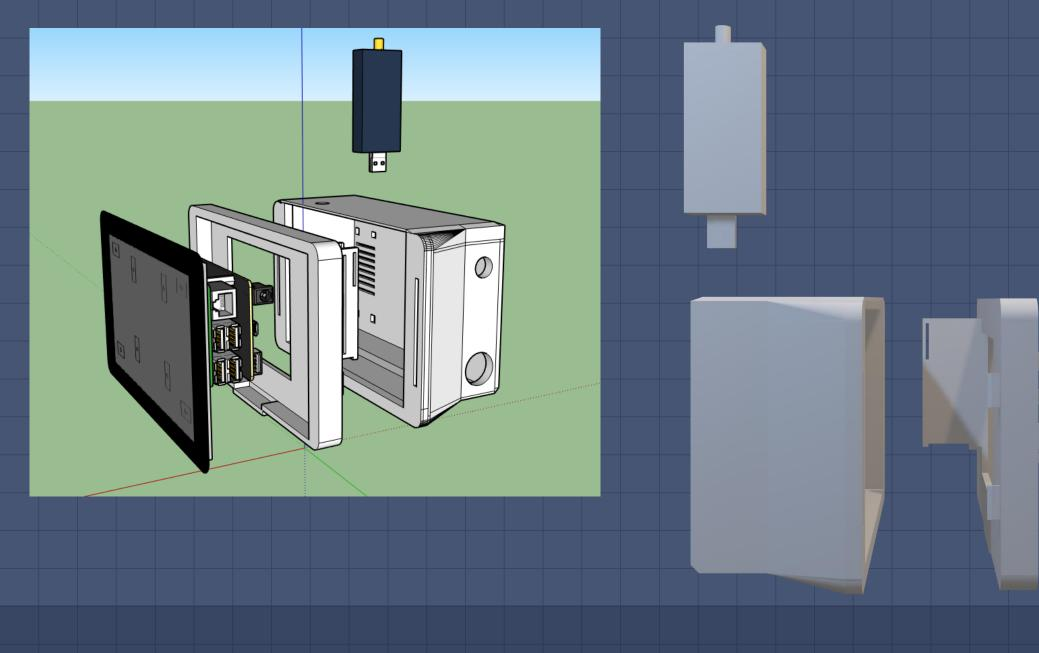
	Ident	Туре	From	Depart	Arrive
l	AWI3915	CRJ2	Washington Dulles Intl (IAD)	05:56p EST	07:25p EST
I	N901LF		N Maine (KPQI)	03:44p EST	05:01p EST
l	PDT6244	E145	Philadelphia Intl (PHL)	03:35p EST	04:58p EST
l	PDT6177	E145	Reagan National (DCA)	03:17p EST	04:49p EST
l	N207JP		Knox County Rgnl (KRKD)	02:55p EST	03:27p EST
l	RPA4743	E75S	Charlotte/Douglas Intl (CLT)	11:25a EST	01:30p EST
l	AWI3881	CRJ2	Washington Dulles Intl (IAD)	11:06a EST	12:40p EST
l	N268JJ	TBM8	Portsmouth Intl At Pease (KPSM)	11:23a EST	12:05p EST
l	N10150		Near Auburn/Lewiston, ME	10:47a EST	11:54a EST
l	PAT356		Long Island MacArthur (KISP)	09:41a EST	11:11a EST
l	N757ZU	C152	Bangor Intl (KBGR)	09:09a EST	10:51a EST
	PDT6270	E145	Philadelphia Intl (PHL)	09:25a EST	10:46a EST
	WIG8406	C208	Portland Intl Jetport (PWM)	09:00a EST	09:44a EST

Example Arrivals and Departures Screens

↑ Maine ▼ KBGR ▼ Courtesy of https://flightaware.com/

Departures

Ident	Туре	То	Depart	Arrive
WIG7406	C208	Portland Intl Jetport (PWM)	07:33p EST	08:18p EST
WIG1203	BE99	Manchester (MHT)	07:01p EST	07:46p EST
WIG1043	BE99	Manchester (MHT)	06:57p EST	07:44p EST
N7565R	P28A	Brunswick Executive (KBXM)	05:59p EST	06:42p EST
PDT6244	E145	Philadelphia Intl (PHL)	05:54p EST	07:15p EST
PDT6178	E145	Reagan National (DCA)	05:24p EST	06:55p EST
N4785U	T210	Laconia Muni (KLCI)	03:25p EST	04:16p EST
N917MM	E50P	Laurence G Hanscom Fld (KBED)	03:14p EST	03:57p EST
N58BV		Laurence G Hanscom Fld (KBED)	02:51p EST	04:00p EST
RPA4743	E75S	Charlotte/Douglas Intl (CLT)	02:20p EST	04:40p EST
AWI3841	CRJ2	Washington Dulles Intl (IAD)	02:12p EST	03:51p EST
N10150		Near Auburn/Lewiston, ME	12:43p EST	result unknown (?)
N268JJ		Near Bar Harbor, ME	12:32p EST	result unknown (?)




3D Modeling

Aviation Assistant ADS-B METAR LiveATC Secondary Case Printing 12/31/2020 - 1/2/2021

3D Printing

6.1

Assembly



Final Result

G

0

Field Test – 1/15/2021

